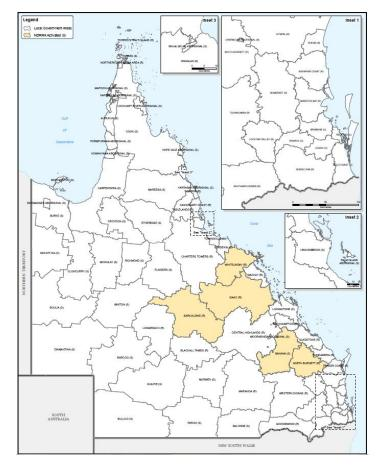
## Disaster Event – Central Queensland Surface Trough, 4 – 8 February 2016



## **Event and Timing -**

A strong surface trough moved north through Central Coast, Central Highlands and Coalfields districts caused heavy rainfall and flooding in Central Queensland region 4 - 8 February 2016.

## Assistance Activated -

The Minister for Police, Fire and Emergency Services activated the Commonwealth/State Natural Disaster Relief and Recovery Arrangements (NDRRA).

## NDRRA Relief Measures Activated -

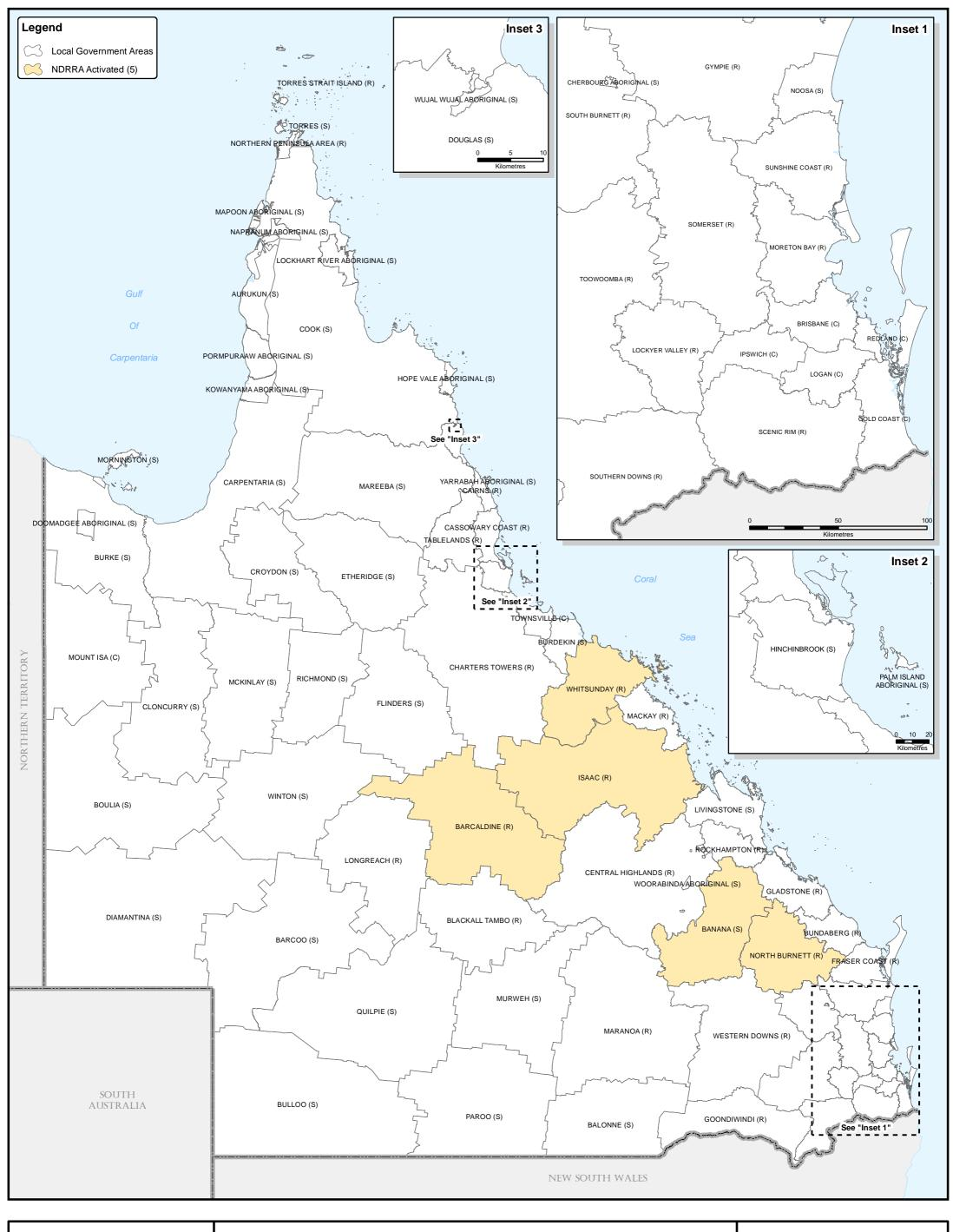
- Counter Disaster Operations
- Restoration of Essential Public Assets

Area formally defined (by the Minister for Police, Fire and Emergency Services) for receipt of NDRRA relief measures –

"Communities in the Central Queensland region affected by the surface trough and associated heavy rainfall and flooding, 4-8 February 2016"

| LGA                            | Counter Disaster Operations | Restoration of Essential Public Assets |
|--------------------------------|-----------------------------|--|
| Banana Shire Council           | √     activated 02/03/16    | √     activated 02/03/16               |
| Barcaldine Regional Council    | √<br>activated 02/03/16     | √<br>activated 02/03/16                |
| Isaac Regional Council         | √<br>activated 24/02/16     | √<br>activated 24/02/16                |
| North Burnett Regional Council |                             | √<br>activated 02/03/16                |
| Whitsunday Regional Council    |                             | √<br>activated 24/02/16                |

Version One (1) Current as at 7 March 2016

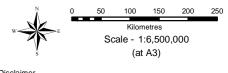


Queensland Reconstruction Authority
1800 110 841
www.qldreconstruction.org.au

Queensland Reconstruction Authority

NDRRA Activations as at 04/03/2016

Central Queensland Surface Trough 4 - 8 February 2016



This map has been prepared for QFES. Other users must satisfy themselves that it is accurate and suitable for their purposes. The Queensland Reconstruction Authority does not accept responsibilit for any loss or damage that may arise from the use of or reliance on this map.